### BK 0 3 7 8 6 PG 0 2 7 2

CLERK'S OFFICE

AMENDED AND APPROVED

Date: 1-9-01

Submitted by:

Chair of the Assembly

at the Request of the Mayor

Prepared by:

Office of Planning,

For Reading:

Development, & Public Works
DECEMBER 12, 2000

ANCHORAGE, ALASKA AR NO. \_\_ 2000-363

A RESOLUTION CONFIRMING AND LEVYING SPECIAL ASSESSMENTS FOR SPECIAL ASSESSMENT DISTRICT NO. 8SR98, WHICH RECONSTRUCTED THE 4<sup>th</sup>/5<sup>th</sup> AVENUE ALLEY BETWEEN 'C' STREET AND 'D' STREET, AND SETTING THE DATE OF ASSESSMENT INSTALLMENT PAYMENTS, INTEREST ON UNPAID ASSESSMENTS, AND PROVIDING FOR PENALTIES AND INTEREST IN THE EVENT OF DELINQUENCY

#### THE ANCHORAGE ASSEMBLY RESOLVES:

Section 1. The improvements authorized in Anchorage Ordinance 98-116 have been completed and actual costs determined. Special assessments are hereby levied against properties benefited by said improvements, as set forth in the attached assessment roll prepared for the district.

Section 2. Timely notice of assessment was sent to each property owner whose property is benefited by the improvements, as indicated on the attached assessment roll. Each property owner was also given notice of a Public Hearing to be held before the Municipal Assembly. This provided property owners an opportunity to present objections and/or inequalities in the assessment roll for the district.

Section 3. In conformance with the notice to the property owners, the Assembly held a Public Hearing on January 9, 2001. At said hearing, all errors and inequalities to which valid objections were raised were corrected. The amounts indicated on the assessment roll are those amounts determined to be assessed. Said amounts are equal to, or less than, the benefit each property derives from the constructed improvements. The assessment roll has been duly certified by the Municipal Clerk.

Section 4. All assessments and installment interest thereon may be paid in approximately equal annual installments, according to the schedule specified in Assembly Resolution No. 93-179. Annual installments are due and payable on or before the \_\_lst \_\_\_ day of \_April \_\_ of each year, with the first such installment coming due and being payable on \_April 1 \_\_, 2001.

Section 5. Interest on the unpaid assessment shall be at the rate equal to the effective interest rate on the last bonds sold to finance similar improvements.

Section 6. Assessment installments not paid when due and payable are delinquent beginning on the day following the date when due and payable. A penalty of eight percent (8%) shall be added to any assessment installment not paid

AM 1092-2000

4 5

25 26 27

before the date of delinquency and both the penalty and the delinquent amount shall draw interest at the rate of eight percent (8%) per annum until paid.


Section 7. A special assessment collection charge, as authorized in Anchorage Municipal Code 19.20.265, will be charged to those properties identified in this resolution.

Within thirty (30) days from the passage of this resolution, Section 8. the Municipal Treasurer shall mail, postage prepaid, a notice to any owner of property whose assessment, schedule of payments, delinquencies, or amount of penalty and interest has been changed as a result of the hearing on the assessment roll. Not more than sixty (60) or less than thirty (30) days before the date said assessment or the first installment thereof shall become delinquent, the Municipal Treasurer shall mail a payment notice to each property owner, but failure to mail such notice shall in no way affect any liability for assessment levied by this resolution.

PASSED AND APPROVED by the Assembly of Anchorage, Alaska, this 9th day of January . <del>2000.</del> 2001.

ATTEST:

unicipal Clerk



# BK 0 3 7 8 6 PG 0 2 7 4

## FINAL ASSESSMENT ROLL 8SR98 ALLEY RECONSTRUCTION ON 4TH/5TH AVENUE ALLEY BETWEEN C STREET AND D STREET

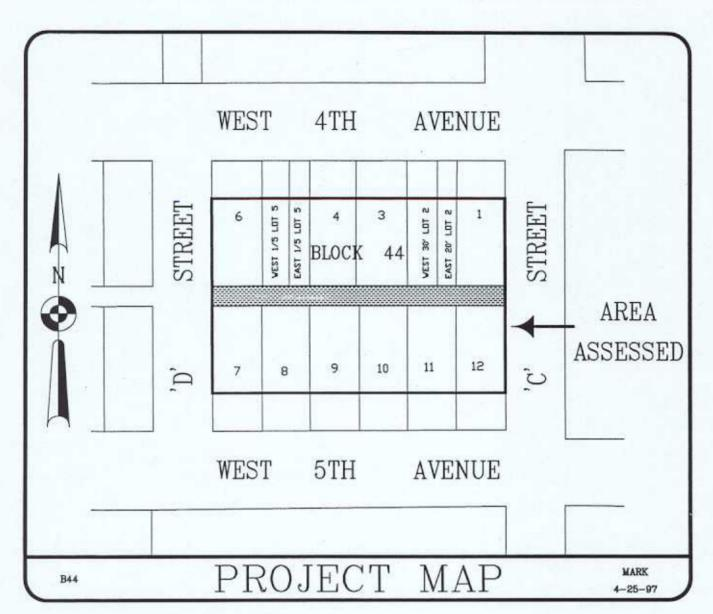
PROPERTY INFORMATION						ASSESSMENT INFORMATION		
ROLL ID	TAXID	APP	SUBDIVISION	BLOCK	LOT	ANNUAL PAYMENTS	ASSESSMENT AMOUNT	PERCEN' SHARE
1	Ī				Lot 12	1	\$473.64	8.34%
2	00210314	000	Original Anchorage Townsite	Block 44	Lot 11	1	\$473.64	8.34%
3	00210315	000	Original Anchorage Townsite	Block 44	Lot 10	1	\$473.64	8.34%
4	00210316	000	Original Anchorage Townsite	Block 44	Lot 9	1	\$473.64	8.34%
5	00210321	000	Original Anchorage Townsite	Block 44	Lot 6	1	\$473.64	8.34%
6	00210322	000	Original Anchorage Townsite	Block 44	Lot 5 West 1/2	1	\$265.24	4.67%
7	00210323	000	Original Anchorage Townsite	Block 44	Lot 5 East 1/2	1	\$208.40	3.67%
8	00210324	000	Original Anchorage Townsite	Block 44	Lot 4 West 1/2	1	\$236.82	4.17%
9	00210325	000	Original Anchorage Townsite	Block 44	Lot 4 East 1/2	1	\$231.87	4.08%
10	00210326	000	Original Anchorage Townsite	Block 44	Lot 3 West 1/2	1	\$236.82	4.17%
11	00210327	000	Original Anchorage Townsite	Block 44	Lot 3 East 1/2	1	\$236.82	4.17%
12	00210328	000	Original Anchorage Townsite	Block 44	Lot 2 West 30'	1	\$284.19	5.00%
13	00210329	000	Original Anchorage Townsite	Block 44	Lot 2 East 20'	1	\$189.46	3.34%
14	00210330	000	Original Anchorage Townsite	Block 44	Lot 1	1	\$473.64	8.34%
15	00210350	000	Original Anchorage Townsite	Block 44	Lot 7	1	\$473.64	8.34%
16	00210351	000	Original Anchorage Townsite	Block 44	Lot 8	1	\$473.64	8.34%
		-				Totals =	\$5.678.76	100.00%

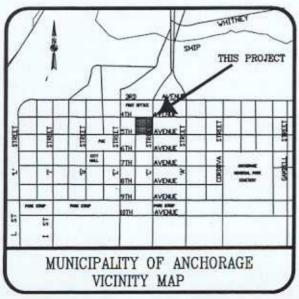
Please record in the Anchorage Recording District

After recording:
Please return to:
Municipality of Anchorage
Project Management &
Engineering
P.O. Box 196650
Anchorage, Alaska 99519-6650

CITY	STATE	ZIP	
Inchorage	AK	99501	
\nchorage	AK	99501	
Anchorage	AK	99501	
Inchorage	AK	99510	
Inchorage	AK	99501	
Inchorage	AK	99501	
ınchorage	AK	99508	
vnchorage	AK	99502	
nchorage	AK	99502	
ınchorage	AK	99503	
ınchorage	AK	99503	
rta Greece	FC	47100	
Big Lake	AK	99652	
Big Lake	AK	99652	
nchorage	AK	99517	
nchorage	AK	99517	

Municipality of Anchorage
Project Management & Engineering





## ORIGINAL TOWNSITE BLOCK 44

## ALLEY PAVING PETITION

WEST 4TH/5TH AVENUE ALLEY PAVING

C STREET TO D STREET

DEPARTMENT OF PUBLIC WORKS
OFFICE OF THE MUNICIPAL ENGINEER

O 05 2001 MR AM
RECORDING DISTRICT REQUESTED BY